

2021 ESRI



GLA: 126,750 SF

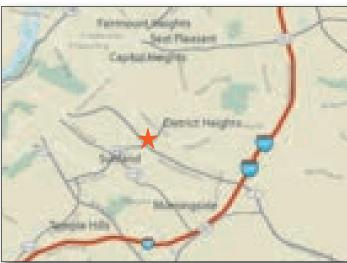
- Community center featuring destination retailers for 'one stop' shopping convenience
- Located in one of the most densely populated areas of Prince George's County
- Within 1/2 mile of Pennsylvania Avenue
- Center boasts a signalized entrance on heavily traveled Silver Hill Road

FEATURED TENANTS

Shoppers Food, CVS/pharmacy

2021 DEMOGRAPHICS

	Population I	I <u>Households</u>	
1 mile	19,910	\$76,950	8,103
3 mile	138,709	\$79,661	54,109
5 mile	361,077	\$83,464	141,070



LOCATION

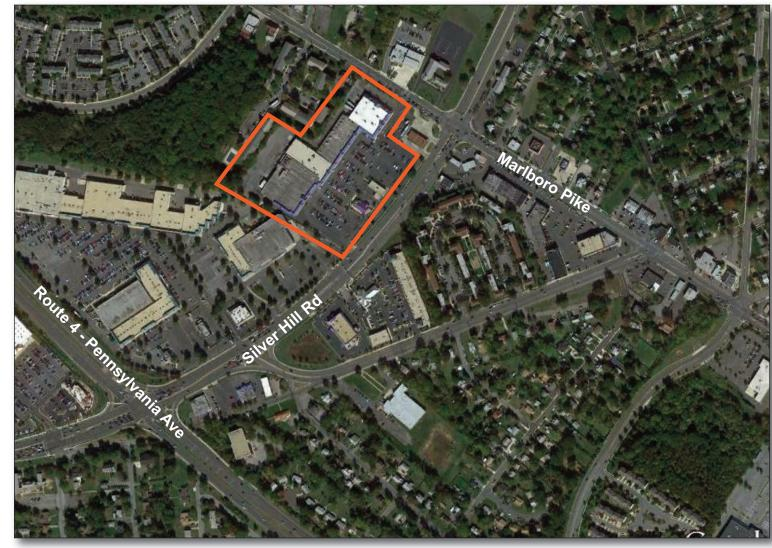
Silver Hill Road & Marlboro Pike - District Heights, MD

LEASING CONTACT

Akiel Pyant 202.736.2804 | APyant@combined.biz



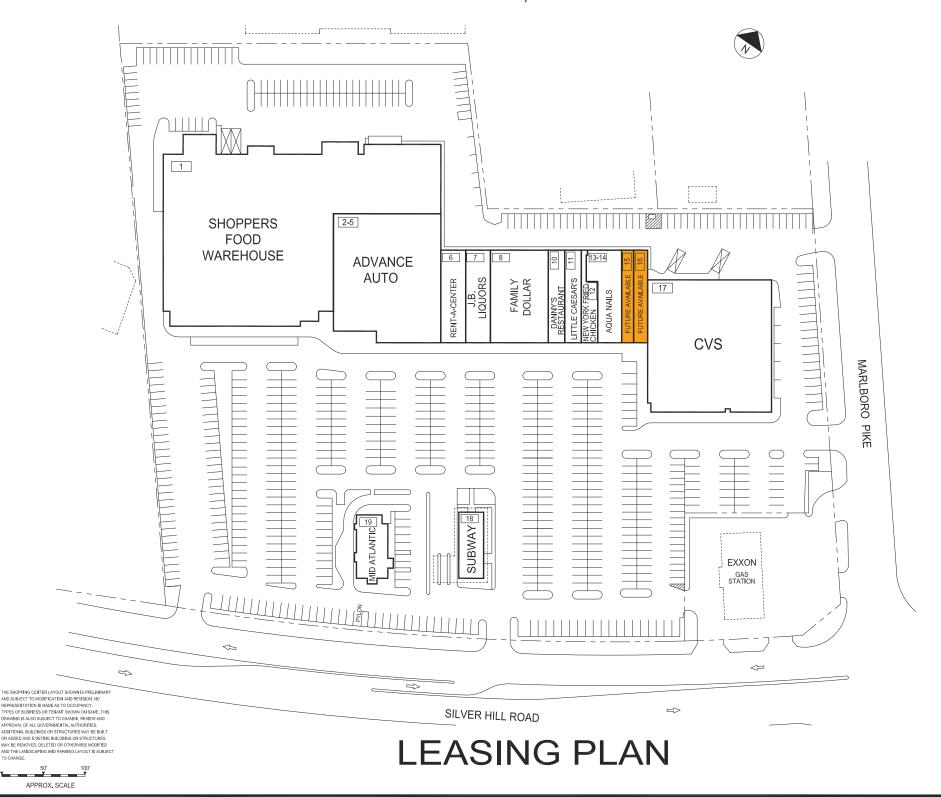


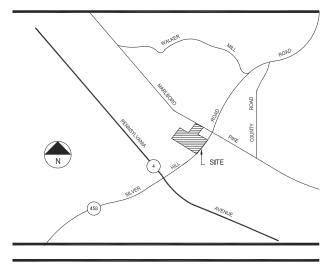




SILVER HILL PLAZA

DISTRICT HEIGHTS, MARYLAND





TENANT ROSTER

51,828 SF

2 - 5	ADVANCE AUTO	19,008 SF	18	SUBWAY	2,534 SI
6	RENT-A-CENTER	3,300 SF	19	MID ATLANTIC SEAFOOD	3,000 SI
7	J.B. LIQUORS	3,300 SF			
8	FAMILY DOLLAR	7,700 SF			
10	DANNY'S RESTAURANT	2,200 SF			
11	LITTLE CAESAR'S	2,200 SF			
12	NEW YORK FRIED CHICK	EN 1,250 SF			
13-14	AQUA NAILS	2,880 SF			
15	FUTURE AVAILABLE	1,500 SF			
16	FUTURE AVAILABLE	1,880 SF			
17	CVS	24,000 SF			
		,			
			_		

SHOPPERS FOOD

PARKING PROVIDED =	
PARKING REQUIRED =	
GLA AS PER RENT ROLL =	126,581 SF
ZONED =	C-2, CSC
REV. DATE =	MAR 2021

FREESTANDING PAD BUILDINGS

SILVER HILL PLAZA

SILVER HILL ROAD & MARLBORO PIKE DISTRICT HEIGHTS, MARYLAND 20747



COMBINED PROPERTIES INCORPORATED

1025 Thomas Jefferson Street NW Suite 700 East Washington, DC 20007 (202) 293-4500 FAX (202) 833-3013